

IALA Buoyage System Region A

Lateral marks

Port hand All red Topmark (if any): can Light (if any): red

Starboard hand All green Topmark (if any): cone Light (if any): green

Preferred channel to port Green/red/green Light (if any): FI(2+1)G

Preferred channel to starboard Red/green/red Light (if any): FI(2+1)R

The direction of buoyage in estuaries and port approaches is generally from seaward. In other areas around the British Isles the general direction of buoyage runs:

Northward along the W coasts and in the Irish Sea Eastward through the English Channel Northward through the North Sea

Where there is doubt buoyage direction is shown thus:

Isolated danger marks

(stationed over a danger with navigable water around) Black with red band Topmark: 2 black balls Light (if any): FI(2) (white)

Special mark

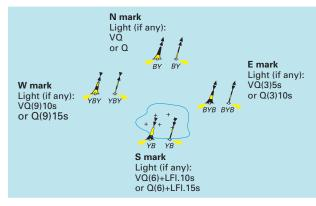
Body shape optional, yellow Topmark (if any): Yellow X Light (if any): FI.Y etc

Safe water marks

(mid-channel and landfall) Red and white vertical stripes Topmark (if any): red ball Light (if any): Iso, Oc, LFI.10s or Mo(A) (white)

Emergency wreck marking buoy Yellow and blue vertical stripes Topmark: upright yellow cross

Cardinal marks





Marine Chart Symbols app (available on iOS) Based on the International Hydrographic Office publication Int 1. Covers more than 800 symbols and abbreviations.

For the latest chart corrections www.imray.com

Small craft symbols

The following symbols are used on larger scale charts and plans

Ø	Visitors' moorings	
V	Visitors' berths	
	Yacht marina	
4	Harbour with yacht berths	
\bigcirc	Fishing harbour	
\mathbf{N}	Public landing	
	Slipway for small craft	
÷	Water tap	
4	Fuel	
3	Public telephone	
\ominus	Customs	
₽	Public house, inn, bar	
×	Restaurant	
F	Yacht or sailing club	
WC	Toilets	
Ρ	Public car park	
0	Launderette	
.	Caravan site	
Ă	Campsite	
*	Nature reserve	
٤	Harbour master	
\bowtie	Post office	
•	Building	
	Airport	
₽	Flagpole/flagstaff	
Ħ	Castle/Fort	
\oplus	Hospital	
모	Notice board	
ŧ₽	Wooded area	
ÎŮ	Beacon (various topmarks)	
Â	Mooring buoy	
С-	Crane	
T	Stake, pole	
S a -	had charactarictics	
Seabed characteristics		
S M Oz	Sand Mud Ooze	

S	Sand
М	Mud
Oz	Ooze
Су	Clay
G	Gravel
Со	Coral
Sn	Shingle
Ρ	Pebbles
St	Stones
R	Rock
Ck	Chalk
Sh	Shells
Wd	Weed
Qz	Quartz
f	fine
т	medium
С	coarse
h	hard
sm	small

so


small soft

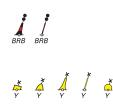
bk broken

Abbreviations

Abbreviations			
Aero	aeronautical light		
Aero RC AIS	aeronautical radiobeacon Automatic Identification		
	System		
Al	alternating		
B Bldg	black building		
Bn	beacon		
Bu CG	blue coastguard station		
Chy	chimney		
Const	construction		
dest dis	destroyed disused		
Dir	directional		
Dk Dn	dock		
dr	dolphin dries		
DW	deep water		
ED Exting	existence doubtful extinguished		
F	fixed		
Fl. FS	flashing		
FS	flagstaff fort		
G	green		
Ho Hosp	house hospital		
Hbr	harbour		
l.	island, islet		
Intens Iso	i Intensified isophase		
L.	lake, loch, lough		
LANBY	Large Automatic Navigational Buoy		
LB	lifeboat station		
Ldg	leading		
LFl (lit)	long-flashing floodlit		
Lt	light		
Lndg Lt Ho	landing for boats lighthouse		
Mag Var	magnetic variation		
M	nautical mile(s)		
m min	metre(s) minute(s)		
Мо	Morse code		
Mon MR	monument Marine Reserve		
Obscd	obscured		
Obstn	obstruction		
Oc occas	occulting occasional		
ODAS	data collection buoy		
	(Ocean Data Acquisition System)		
Or	orange		
Prohib Pt	prohibited		
Pyl	point pylon		
Q	quick-flashing		
R R.	red river		
Racon	radar transponder beacon		
Radome	radar dome reported		
Rep Rk	rock		
RoRo	roll-on roll-off ferry		
ru	terminal ruin		
S	second(s)		
SC Sp	sailing club		
SS	spire signal station		
Sta	station		
Tr TSS	tower Traffic Separation Scheme		
Vi	violet		
vis VQ	visible very quick-flashing		
Ŵ	white		
Whis	whistle		
Wk Y	wreck yellow		
YC	yacht club		

Any symbol shown with caption in bold type denotes the object is conspicuous





кŶ.

